
TRACT 42013 - Bossier and Caddo Parishes, Louisiana

All of the lands now or formerly constituting the beds and bottoms of all water bodies of every nature and description as to which title is vested in the State of Louisiana, together with all islands arising therein and other lands formed by accretion or by reliction, where allowed by law, excepting tax adjudicated lands, and not presently under mineral lease on April 13, 2011, situated in Bossier and Caddo Parishes, Louisiana, and more particularly described as follows: Beginning at a point having Coordinates of X = 1,612,800.00 and Y = 727,000.00; thence South approximately 7,124 feet to a point on the Eastern boundary of State Lease 2066 having a Coordinate of X = 1,612,800.00; thence along the No. meanders of the boundary of said State Lease No. 2066 the following: Northwesterly, Westerly, Southeasterly, Southerly and Southwesterly to a point on the Northern boundary of State Lease No. 5580; thence Westerly along the Northern boundary of said State Lease No. 5580 to its Northernmost Northwest corner; thence Westerly, on a straight line, approximately 7,672 feet to a point on the East boundary of State Lease No. 19501, as amended, having Coordinates of X = 1,600,448.60 and Y =711,519.60; thence North 327.77 feet along the East boundary of said State Lease No. 19501 to its Northeast corner having Coordinates of X = 1,600,448.60 and Y = 711,847.37; thence North 15,152.63 feet to a point having Coordinates of X = 1,600,448.60 and Y = 727,000.00; thence East 12,351.40 feet to the point of beginning, LESS AND EXCEPT that portion, if any, of State Lease No. 2066 and State Lease No. 5580 that may lie within the above described tract, containing approximately 490 acres, all as more particularly outlined on a plat on file in the Office of Mineral Resources, Department of Natural Resources. All bearings, distances and coordinates are based on Louisiana Coordinate System of 1927, (North or South Zone), where applicable.

Bidder	Cash	Price/	Rental	Oil	Gas	Other
	Payment	Acre				

Applicant: MEDUSA OIL & GAS PROPERTIES



TRACT 42014 - Bossier and Caddo Parishes, Louisiana

All of the lands now or formerly constituting the beds and bottoms of all water bodies of every nature and description as to which title is vested in the State of Louisiana, together with all islands arising therein and other lands formed by accretion or by reliction, where allowed by law, excepting tax adjudicated lands, and not presently under mineral lease on April 13, 2011, situated in Bossier and Caddo Parishes, Louisiana, and more particularly described as follows: Beginning at a point having Coordinates of X = 1,612,800.00 and Y = 727,000.00; thence East 16,500.00 feet to a point having Coordinates of X = 1,629,300.00 and Y = 727,000.00; thence South 16,200.00 feet to a point having Coordinates of X = 1,629,300.00 and Y = 710,800.00; thence West approximately 8,446 feet to a point on the Eastern boundary of State Lease No. 5580 having a Coordinate of Y = 710,800.00; thence along the boundary of said State Lease No. 5580 the following: Northerly to its Northeast corner and Westerly to the Southeast corner of State Lease No. 2066; thence along the meanders of the boundary of said State Lease No. 2066 the following: Northeasterly, Northerly and Northwesterly to a point of intersection with a North-South line having a Coordinate of X = 1,612,800.00; thence North approximately 7,124 feet along said line to the point of beginning, LESS AND EXCEPT that portion, if any, of State Lease No. 2066 and State Lease No. 5580 that may lie within the above described tract, containing approximately 129 acres, all as more particularly outlined on a plat on file in the Office of Mineral Resources, Department of Natural Resources. All bearings, distances and coordinates are based on Louisiana Coordinate System of 1927, (North or South Zone), where applicable.

Applicant: MEDUSA OIL & GAS PROPERTIES

Bidder	Cash	Price/	Rental	Oil	Gas	Other
	Payment	Acre				



TRACT 42015 - Bossier Parish, Louisiana

All of the lands now or formerly constituting the beds and bottoms of all water bodies of every nature and description as to which title is vested in the State of Louisiana, together with all islands arising therein and other lands formed by accretion or by reliction, where allowed by law, excepting tax adjudicated lands, and not presently under mineral lease on 2011, situated in Bossier Parish, Louisiana, April 13, and more particularly described as follows: Beginning at a point having Coordinates of X = 1,639,324.24 and Y = 710,800.00; thence South 00 degrees 27 minutes 50 seconds West 15,607.90 feet to a point having Coordinates of X = 1,639,197.86 and Y = 695,192.62; thence Westerly approximately 18,395 feet to the Southeast corner of State Lease No. 5580; thence Northerly along Eastern boundary of said State Lease No. 5580 to a point of the intersection with a East-West line having a Coordinate of Y = 710,800.00; thence East approximately 18,467 feet along said line to the point of beginning, LESS AND EXCEPT that portion, if any, of State Lease No. 5580 that may lie within the above described tract, containing approximately 55 acres, all as more particularly outlined on a plat on file in the Office of Mineral Resources, Department of Natural Resources. All bearings, distances and coordinates are based on Louisiana Coordinate System of 1927, (North or South Zone), where applicable.

Applicant: MEDUSA OIL & GAS PROPERTIES

Bidder	Cash	Price/ Acre	Rental	Oil	Gas	Other
	Payment	Acre				



TRACT 42016 - Sabine Parish, Louisiana

All of the lands now or formerly constituting the beds and bottoms of all water bodies of every nature and description the title of which vests in the State of Louisiana, together with all islands arising therein and other lands formed by accretion or by reliction, where allowed by law, excepting tax adjudicated lands, and not presently under mineral lease on 2011, situated in Sabine Parish, Louisiana, April 13, and more particularly described as follows: Beginning at a point having Coordinates of X = 1,588,600.00 and Y = 359,971.88; thence North 16 degrees 52 minutes seconds West 8,650.47 feet to a point having Coordinates of X = 19 1,586,089.35 and Y = 368,250.00; thence East 1,910.65 feet to a point having Coordinates of X = 1,588,000.00 and Y = 368,250.00, said point being the Southwest corner of State Lease No. 20373; thence East 8,094.00 feet along said State Lease No. 20373 to a point having Coordinates of X = 1,596,094.00 and Y = 368,250.00; thence South 8,328.47 feet to a point having Coordinates of X = 1,596,094.00 and Y = 359,921.54; thence North 89 degrees 36 minutes 54 seconds West 7,494.17 feet to the point of beginning, containing 52 acres, LESS AND EXCEPT that portion thereof, if any, located West of the boundary line between the States of Texas and Louisiana as determined by the report of the Special Master and adjudicated by the Supreme Court of the United States in litigation styled Texas v. Louisiana, et al No. 36 Original, or as otherwise approved by said court, all as more particularly outlined on a plat on file in the Office of Mineral Resources, Department of Natural Resources. All bearings, distances and coordinates are based on Louisiana Coordinate System of 1927, (North or South Zone), where applicable.

NOTE: The above description of the Tract nominated for lease has been provided and corrected, where required, exclusively by the nomination party. Any mineral lease selected from this Tract and awarded by the Louisiana State Mineral and Energy Board shall be without warranty of any kind, either express, implied, or statutory, including, but not limited to, the implied warranties of merchantability and fitness for a particular purpose. Should the mineral lease awarded by the Louisiana State Mineral and Energy Board be subsequently modified, cancelled or abrogated due to the existence of conflicting leases, operating agreements, private claims or other future obligations or conditions which may affect all or any portion of the leased Tract, it shall not relieve the Lessee of the obligation to pay any bonus due thereon to the Louisiana State Mineral and Energy Board, nor shall the Louisiana State Mineral and Energy Board be obligated to refund any consideration paid by the Lessor prior to such modification, cancellation, or abrogation, including, but not limited to, bonuses, rentals and royalties.

NOTE: The Office of Mineral Resources will require a minimum bonus of \$1500 per acre and a minimum royalty of 25%.

Applicant: STAFF, OFFICE OF MINERAL RESOURCES

Bidder	Cash	Price/	Rental	Oil	Gas	Other
	Payment	Acre				



TRACT 42017 - Sabine Parish, Louisiana

All of the lands now or formerly constituting the beds and bottoms of all water bodies of every nature and description the title of which vests in the State of Louisiana, together with all islands arising therein and other lands formed by accretion or by reliction, where allowed by law, excepting tax adjudicated lands, and not presently under mineral lease on 2011, situated in Sabine Parish, Louisiana, April 13, and more particularly described as follows: Beginning at a point having Coordinates of X = 1,588,600.00 and Y = 359,971.88; thence South 89 degrees 36 minutes seconds East 7,494.17 feet to a point having Coordinates of X = 54 1,596,094.00 and Y = 359,921.54; thence South 5,363.46 feet to a point having Coordinates of X = 1,596,094.00 and Y = 354,558.07; thence North 89 minutes 19 seconds West 669.91 feet degrees 14 to a point having of X = 1,595,424.15 and Y = 354,566.97; thence South 00 Coordinates seconds West 674.20 feet to minutes 43 point degrees 08 а having Coordinates of X = 1,595,422.44 and Y = 353,892.78; thence South 89 degrees 15 minutes 31 seconds East 671.61 to a point having Coordinates of X = 1,596,094.00 and Y = 353,884.09; thence South 673.98 feet to a point having Coordinates of X = 1,596,094.00 and Y = 353,210.11; thence North 89 degrees 16 minutes 42 seconds West 2,693.29 feet to a point having Coordinates of X = 1,593,400.93 and Y = 353,244.02; thence South 00 degrees 34 minutes 51 seconds West 1,349.72 feet to a point having Coordinates of X = 1,593,387.25 and Y = 351,894.37; thence South 89 19 minutes 04 seconds East 286.45 feet to degrees a point having Coordinates of X = 1,593,673.67 and Y = 351,890.96; thence South 75 degrees 28 minutes 48 seconds West 5,241.07 feet to a point having Coordinates of X = 1,588,600.00 and Y = 350,576.93; thence North 9,394.95 feet to the point of beginning, containing 100.23 acres, LESS AND EXCEPT that portion thereof, if any, located West of the boundary line between the States of Texas and Louisiana as determined by the report of the Special Master and adjudicated by the Supreme Court of the United States in litigation styled Texas v. Louisiana, et al No. 36 Original, or as otherwise approved by said court, all as more particularly outlined on a plat on file in the Office of Mineral Resources, Department of Natural Resources. All bearings, distances and coordinates are based on Louisiana Coordinate System of 1927, (North or South Zone), where applicable.

NOTE: The above description of the Tract nominated for lease has been provided and corrected, where required, exclusively by the nomination party. Any mineral lease selected from this Tract and awarded by the Louisiana State Mineral and Energy Board shall be without warranty of any kind, either express, implied, or statutory, including, but not limited to, the implied warranties of merchantability and fitness for a particular purpose. Should the mineral lease awarded by the Louisiana State Mineral and Energy Board be subsequently modified, cancelled or abrogated due to the existence of conflicting leases, operating agreements, private claims or other future obligations or conditions which may affect all or any portion of the leased Tract, it shall not relieve the Lessee of the obligation to pay any bonus due thereon to the Louisiana State Mineral and Energy Board, nor shall the Louisiana State Mineral and Energy Board be obligated to refund any consideration paid by the Lessor prior to such modification, cancellation, or abrogation, including, but not limited to, bonuses, rentals and royalties.

NOTE: The Office of Mineral Resources will require a minimum bonus of \$1500 per acre and a minimum royalty of 25%.

Applicant: STAFF, OFFICE OF MINERAL RESOURCES

Cash	Price/	Rental	Oil	Gas	Other
Payment	Acre				




TRACT 42018 - Lasalle Parish, Louisiana

All of the lands now or formerly constituting the beds and bottoms of all water bodies of every nature and description as to which title is vested in the State of Louisiana, together with all islands arising therein and other lands formed by accretion or by reliction, where allowed by law, excepting tax adjudicated lands, and not presently under mineral lease on 2011, situated in Lasalle Parish, Louisiana, April 13, and more particularly described as follows: Beginning at the Southwest corner of State Lease No. 20046, also being on the North boundary of State Lease No. 18951, having Coordinates of X = 2,122,818.65 and Y = 322,260.00, thence North 89 degrees 58 minutes 50 seconds West along the North boundary of said State Lease No. 18951 for 58.65 feet to the Southeast corner of State 16827, having Coordinates of X = 2,122,760.00 and Lease No. Y = 322,260.00; thence North along the East boundary of said State Lease No. 16827 for 1,320.00 feet to the Northeast corner thereof, having Coordinates of X = 2,122,760.00 and Y = 323,580.00; thence leaving said lease boundary, go East for 54.84 feet to a point on the West boundary of State Lease No. 20046, having Coordinates of X = 2,122,814.84 and Y = 323,580.00; thence go South 00 degrees 09 minutes 55 seconds East along the West boundary of said State Lease No. 20046 for 1,320.03 feet to the point of beginning, containing approximately 1 acre, all as more particularly outlined on a plat on file in the Office of Mineral Resources, Department of Natural Resources. All bearings, distances and coordinates are based on Louisiana Coordinate System of 1927, (North or South Zone), where applicable.

Applicant: BUENA VISTA CORPORATION

Bidder	Cash	Price/	Rental	Oil	Gas	Other
	Payment	Acre				




TRACT 42019 - Lasalle Parish, Louisiana

All of the lands now or formerly constituting the beds and bottoms of all water bodies of every nature and description as to which title is vested in the State of Louisiana, together with all islands arising therein and other lands formed by accretion or by reliction, where allowed by law, excepting tax adjudicated lands, and not presently under mineral lease on 2011, situated in Lasalle Parish, Louisiana, April 13, and more follows: Beginning at particularly described as a point on having Coordinates of X = 2,103,160.00 and Y = 310,295.23; thence Easterly approximately 7,849 feet to a point on the West boundary of the most western retained tract of State Lease No. 1461, as amended; thence Southerly approximately 962 feet along the western boundary of said most western retained tract of State Lease No. 1461 to its Southwest corner and a point on the west boundary of State Lease No. 19857; thence continue Southerly approximately 6,786 feet along the western boundary of said State Lease No. 19857 to its Southwest corner and the Northwest corner of the southern retained tract of State Lease No. 1462, as amended and the Northeast corner of State Lease No. 19860; thence North 82 degrees 43 minutes 27 seconds West approximately 2,684 feet along the north boundary of said State Lease No. 19860 to the Southeast corner of State Lease No. 19856 having Coordinates of X = 2,108,534.02 and Y = 302,889.64; thence Northerly approximately 2,446 feet along the east boundary of said State Lease No. 19856 to its Northeast corner and the Southwest corner of the most northwest portion of State Lease No. 1462, as amended; thence along the boundaries of said most northwest portion of State Lease No. 1462 the following: Easterly, Northerly, Westerly and Southerly back to the Northeast corner of said State Lease No. 19856; thence along the boundary of said State Lease No. 19856 the following: Westerly approximately 2,734 feet to a point having Coordinates of X = 2,105,800.00 and Y = 305,335.46and South 2,096.76 feet to its Southwest corner and the Northwest corner of said State Lease No. 19860 having Coordinates of X = 2,105,800.00 and Y = 303,238.70; thence continue South 1,928.70 feet along the west boundary of said State Lease No. 19860 to the Northeast corner of State Lease No. 16826 having Coordinates of X = 2,105,800.00 and Y = 301,310.00; thence West 2,640.00 feet along the north boundary of said State Lease No. 16826 to its Northwest corner having Coordinates of X = 2,103,160.00 and Y = 301,310.00; thence North 8,985.23 feet to the point of beginning, (This lease includes only waterbottoms claimed and owned by the state and specifically excludes any School Indemnity land within above mentioned tract), containing approximately **454** acres, all as more particularly outlined on a plat on file in the Office of Mineral Resources, Department of Natural Resources. All bearings, distances and coordinates are based on Louisiana Coordinate System of 1927, (North or South Zone), where applicable.

NOTE: The above description of the Tract nominated for lease has been provided and corrected, where required, exclusively by the nomination party. Any mineral lease selected from this Tract and awarded by the Louisiana State Mineral and Energy Board shall be without warranty of any kind, either express, implied, or statutory, including, but not limited to, the implied warranties of merchantability and fitness for a particular purpose. Should the mineral lease awarded by the Louisiana State Mineral and Energy Board be subsequently modified, cancelled or abrogated due to the existence of conflicting leases, operating agreements, private claims or other future obligations or conditions which may affect all or any portion of the leased Tract, it shall not relieve the Lessee of the obligation to pay any bonus due thereon to the Louisiana State Mineral and Energy Board, nor shall the Louisiana State Mineral and Energy Board obligated to refund any consideration paid by the Lessor prior to such modification, cancellation, or abrogation, including, but not limited to, bonuses, rentals and royalties.

Applicant: LESLIE M COOPER

Bidder	Cash	Price/	Rental	Oil	Gas	Other
	Payment	Acre				



TRACT 42020 - Avoyelles Parish, Louisiana

All of the lands now or formerly constituting the beds and bottoms of all water bodies of every nature and description as to which title is vested in the State of Louisiana, together with all islands arising therein and other lands formed by accretion or by reliction, where allowed by law, excepting tax adjudicated lands, and not presently under mineral lease on in Avoyelles Parish, April 13, 2011, situated Louisiana, and more particularly described as follows: Beginning at a point on having Coordinates of X = 1,732,098.79 and Y = 884,624.26; thence East 18,480.00 feet to a point having Coordinates of X = 1,750,578.79 and Y = 884,624.26; thence South 13,180.00 feet to a point having Coordinates of X = 1,750,578.79 and Y = 871,444.26; thence West 18,480.00 feet to a point having Coordinates of X = 1,732,098.79 and Y = 871,444.26; thence North 13,180.00 feet to the point of beginning, containing approximately 68 acres, all as more particularly outlined on a plat on file in the Office of Mineral Resources, Department of Natural Resources. All bearings, distances and coordinates are based on Louisiana Coordinate System of 1927, (North or South Zone), where applicable.

NOTE: The above description of the Tract nominated for lease has been provided and corrected, where required, exclusively by the nomination party. Any mineral lease selected from this Tract and awarded by the Louisiana State Mineral and Energy Board shall be without warranty of any kind, either express, implied, or statutory, including, but not limited to, the implied warranties of merchantability and fitness for a particular purpose. Should the mineral lease awarded by the Louisiana State Mineral and Energy Board be subsequently modified, cancelled or abrogated due to the existence of conflicting leases, operating agreements, private claims or other future obligations or conditions which may affect all or any portion of the leased Tract, it shall not relieve the Lessee of the obligation to pay any bonus due thereon to the Louisiana State Mineral and Energy Board, nor shall the Louisiana State Mineral and Energy Board be obligated to refund any consideration paid by the Lessor prior to such modification, cancellation, or abrogation, including, but not limited to, bonuses, rentals and royalties.

Bidder	Cash	Price/	Rental	Oil	Gas	Other
	Payment	Acre				

Applicant: LESLIE M. COOPER



TRACT 42021 - Avoyelles Parish, Louisiana

All of the lands now or formerly constituting the beds and bottoms of all water bodies of every nature and description as to which title is vested in the State of Louisiana, together with all islands arising therein and other lands formed by accretion or by reliction, where allowed by law, excepting tax adjudicated lands, and not presently under mineral lease on April 13, 2011, situated in Avoyelles Parish, Louisiana, and more follows: Beginning at particularly described as a point on having Coordinates of X = 1,770,160.27 and Y = 884,352.81; thence East 18,480.00 feet to a point having Coordinates of X = 1,788,640.27 and Y = 884,352.81; thence South 13,180.00 feet to a point having Coordinates of X = 1,788,640.27 and Y = 871,172.81; thence West 18,480.00 feet to a point having Coordinates of X = 1,770,160.27 and Y = 871,172.81; thence North 13,180.00 feet to the point of beginning, LESS AND EXCEPT that portion, if any, of the above described tract that lies within the boundary of the Spring Bayou WMA, (This lease includes only waterbottoms claimed and owned by the state and specifically excludes any School Indemnity land within above mentioned tract), containing approximately 66 acres, all as more particularly outlined on a plat on file in the Office of Mineral Resources, Department of Natural Resources. All bearings, distances and coordinates are based on Louisiana Coordinate System of 1927, (North or South Zone), where applicable.

Applicant: LESLIE M. COOPER

Bidder	Cash	Price/	Rental	Oil	Gas	Other
	Payment	Acre				



TRACT 42022 - Avoyelles Parish, Louisiana

All of the lands now or formerly constituting the beds and bottoms of all water bodies of every nature and description as to which title is vested in the State of Louisiana, together with all islands arising therein and other lands formed by accretion or by reliction, where allowed by law, excepting tax adjudicated lands, and not presently under mineral lease on April 13, 2011, situated in Avoyelles Parish, Louisiana, and more particularly described as follows: Beginning at a point on having Coordinates of X = 1,728,177.67 and Y = 871,444.26; thence East 18,480.00 feet to a point having Coordinates of X = 1,746,657.67 and Y = 871,444.26; thence South 18,480.00 feet to a point having Coordinates of X = 1,746,657.67 and Y = 852,964.26; thence West 18,480.00 feet to a point having Coordinates of X = 1,728,177.67 and Y = 852,964.26; thence North 18,480.00 feet to the point of beginning, (This lease includes only waterbottoms claimed and owned by the state and specifically excludes any land which the state may claim or own and to which the mineral rights are vested in the state), containing approximately 59 acres, all as more particularly outlined on a plat on file in the Office of Mineral Resources, Department of Natural Resources. All bearings, distances and coordinates are based on Louisiana Coordinate System of 1927, (North or South Zone), where applicable.

Applicant: LESLIE M. COOPER

Bidder	Cash	Price/	Rental	Oil	Gas	Other
	Payment	Acre				

