TRACT 42033 - Avoyelles Parish, Louisiana

All of the lands now or formerly constituting the beds and bottoms of all water bodies of every nature and description as to which title is vested in the State of Louisiana, together with all islands arising therein and other lands formed by accretion or by reliction, where allowed by law, excepting tax adjudicated lands, and not presently under mineral lease on in Avoyelles Parish, April 13, 2011, situated Louisiana, particularly described as follows: Beginning at a point on having Coordinates of X = 1,744,512.16 and Y = 836,255.61; thence East 18,480.00 feet to a point having Coordinates of X = 1,762,992.16 and Y = 836,255.61; thence South 18,480.00 feet to a point having Coordinates of 1,762,992.16 and Y = 817,775.61; thence West 18,480.00 feet to a point having Coordinates of X = 1,744,512.16 and Y = 817,775.61; thence North 18,480.00 feet to the point of beginning, containing approximately 53 acres, all as more particularly outlined on a plat on file in the Office of Mineral Resources, Department of Natural Resources. All bearings, distances and coordinates are based on Louisiana Coordinate System of 1927, (North or South Zone), where applicable.

NOTE: The above description of the Tract nominated for lease has been provided and corrected, where required, exclusively by the nomination party. Any mineral lease selected from this Tract and awarded by the Louisiana State Mineral and Energy Board shall be without warranty of any kind, either express, implied, or statutory, including, but not limited to, the implied warranties of merchantability and fitness for a particular purpose. Should the mineral lease awarded by the Louisiana State Mineral and Energy Board be subsequently modified, cancelled or abrogated due to the existence of conflicting leases, operating agreements, private claims or other future obligations or conditions which may affect all or any portion of the leased Tract, it shall not relieve the Lessee of obligation to pay any bonus due thereon to the Louisiana State Mineral and Energy Board, nor shall the Louisiana State Mineral and Energy Board be obligated to refund any consideration paid by the Lessor prior to such modification, cancellation, or abrogation, including, but not limited to, bonuses, rentals and royalties.


Bidder	Cash	Price/	Rental	Oil	Gas	Other
	Payment	Acre				



TRACT 42034 - Avoyelles and Pointe Coupee Parishes, Louisiana

All of the lands now or formerly constituting the beds and bottoms of all water bodies of every nature and description as to which title is vested in the State of Louisiana, together with all islands arising therein and other lands formed by accretion or by reliction, where allowed by law, excepting tax adjudicated lands, and not presently under mineral lease on 2011, situated in Avoyelles and Pointe Coupee Parishes, Louisiana, and more particularly described as follows: Beginning at a point on having Coordinates of X = 1,850,825.79 and Y = 827,011.25; thence East 4,049.03 feet to a point having Coordinates of X = 1,854,874.83 and Y= 827,011.25; thence South 00 degrees 22 minutes 04 seconds West 18,480.00 feet to a point having Coordinates of X = 1,854,756.20 and Y = 808,531.63; thence West 3,930.41 feet to a point having Coordinates of X = 1,850,825.79 and Y = 808,531.63; thence North 18,479.62 feet to the point of beginning, estimated to contain 897 acres, all as more particularly outlined on a plat on file in the Office of Mineral Resources, Department of Natural Resources. All bearings, distances and coordinates are based on Louisiana Coordinate System of 1927, (North or South Zone), applicable.


Bidder	Cash	Price/	Rental	Oil	Gas	Other
	Payment	Acre				



TRACT 42035 - Avoyelles Parish, Louisiana

All of the lands now or formerly constituting the beds and bottoms of all water bodies of every nature and description as to which title is vested in the State of Louisiana, together with all islands arising therein and other lands formed by accretion or by reliction, where allowed by law, excepting tax adjudicated lands, and not presently under mineral lease on April 13, 2011, situated in Avoyelles Parish, Louisiana, and more follows: Beginning at particularly described as a point on Coordinates of X = 1,724,003.63 and Y = 825,228.22; thence East 18,202.95 feet to a point having Coordinates of X = 1,742,206.58 and Y = 825,228.22; thence South 18,480.00 feet to a point having Coordinates of X = 1,742,206.58 and Y = 806,748.22; thence West 18,202.95 feet to a point having Coordinates of X = 1,724,003.63 and Y = 806,748.22; thence North 8,787.78 feet to a point on the south boundary of State Lease No. 17880 having Coordinates of X = 1,724,003.63 and Y = 815,536.00; thence along the boundaries of said State Lease No. 17880 the following: East 5,496.37 feet to a point having Coordinates of X = 1,729,500.00 and Y = 815,536.00, North 5,700.00 feet to a point having Coordinates of X = 1,729,500.00 and Y = 821,236.00 and West 5,496.37 feet to a point having Coordinates of X =1,724,003.63 and Y = 821,236.00; thence North 3,992.22 feet to the point of beginning, estimated to contain 34 acres, all as more particularly outlined on a plat on file in the Office of Mineral Resources, Department of Natural Resources. All bearings, distances and coordinates are based on Louisiana Coordinate System of 1927, (North or South Zone), applicable.

Bidder	Cash	Price/	Rental	Oil	Gas	Other
	Payment	Acre				



TRACT 42036 - Avoyelles Pointe Coupee and St. Landry Parishes, Louisiana

All of the lands now or formerly constituting the beds and bottoms of all water bodies of every nature and description as to which title is vested in the State of Louisiana, together with all islands arising therein and other lands formed by accretion or by reliction, where allowed by law, excepting tax adjudicated lands, and not presently under mineral lease on April 13, 2011, situated in Avoyelles Pointe Coupee and St. Landry Parishes, Louisiana, and more particularly described as follows: Beginning at a point on having Coordinates of X = 1,845,427.67 and Y = 808,531.63; thence East 9,328.54 feet to a point having Coordinates of 1,854,756.20 and Y = 808,531.63; thence South 05 degrees 51 minutes 54 seconds East 18,214.35 feet to a point having Coordinates of X = 1,856,617.43 and Y = 790,412.62; thence West 9,350.97 feet to a point having Coordinates of X = 1,847,266.46 and Y = 790,412.62; thence North 20 degrees 59 minutes 18 seconds West 5,133.74 feet to a point having Coordinates of X = 1,845,427.67 and Y = 795,205.75; thence North 13,325.88 feet to the point of beginning, estimated to contain 1061 acres, all as more particularly outlined on a plat on file in the Office of Mineral Resources, Department of Natural Resources. All bearings, distances and coordinates are based on Louisiana Coordinate System of 1927, (North or South Zone), where applicable.

Bidder	Cash	Price/	Rental	Oil	Gas	Other
	Payment	Acre				




TRACT 42037 - Avoyelles Evangeline and St. Landry Parishes, Louisiana

All of the lands now or formerly constituting the beds and bottoms of all water bodies of every nature and description as to which title is vested in the State of Louisiana, together with all islands arising therein and other lands formed by accretion or by reliction, where allowed by law, excepting tax adjudicated lands, and not presently under mineral lease on April 13, 2011, situated in Avoyelles Evangeline and St. Landry Parishes, Louisiana, and more particularly described as follows: Beginning at a point on having Coordinates of X = 1,721,726.58 and Y = 806,748.22; thence East 18,480.00 feet to a point having Coordinates of X = 1,740,206.58 and Y = 806,748.22; thence South 18,480.00 feet to a point having Coordinates of X = 1,740,206.58 and Y = 788,268.22; thence West 18,480.00 feet to a point having Coordinates of X = 1,721,726.58 and Y = 788,268.22; thence North 18,480.00 feet to the point of beginning, containing approximately 59 acres, all as more particularly outlined on a plat on file in the Office of Mineral Resources, Department of Natural bearings, distances and coordinates are based on Louisiana Coordinate System of 1927, (North or South Zone), where applicable.

NOTE: The above description of the Tract nominated for lease has been provided and corrected, where required, exclusively by the nomination party. Any mineral lease selected from this Tract and awarded by the Louisiana State Mineral and Energy Board shall be without warranty of any kind, either express, implied, or statutory, including, but not limited to, the implied warranties of merchantability and fitness for a particular purpose. Should the mineral lease awarded by the Louisiana State Mineral and Energy Board be subsequently modified, cancelled or abrogated due to the existence of conflicting leases, operating agreements, private claims or other future obligations or conditions which may affect all or any portion of the leased Tract, it shall not relieve the Lessee of obligation to pay any bonus due thereon to the Louisiana State Mineral and Energy Board, nor shall the Louisiana State Mineral and Energy Board be obligated to refund any consideration paid by the Lessor prior to such modification, cancellation, or abrogation, including, but not limited to, bonuses, rentals and royalties.

Bidder	Cash	Price/	Rental	Oil	Gas	Other
	Payment	Acre				



TRACT 42038 - Pointe Coupee and St. Landry Parishes, Louisiana

All of the lands now or formerly constituting the beds and bottoms of all water bodies of every nature and description as to which title is vested in the State of Louisiana, together with all islands arising therein and other lands formed by accretion or by reliction, where allowed by law, excepting tax adjudicated lands, and not presently under mineral lease on 2011, situated in Pointe Coupee and St. Landry Parishes, Louisiana, and more particularly described as follows: Beginning at a point on having Coordinates of X = 1,847,266.46 and Y = 790,412.62; thence East 9,350.97 feet to a point having Coordinates of X = 1,856,617.43 and Y= 790,412.62; thence South 20 degrees 55 minutes 17 seconds East 15,644.89 feet to a point having Coordinates of X = 1,862,204.00 and Y = 775,799.18; thence West 7,379.38 feet to a point having Coordinates of 1,854,824.63 and Y = 775,799.18; thence North 54 degrees 08 minutes 41 seconds West 7,657.27 feet to a point having Coordinates of 1,848,618.41 and Y = 780,284.34; thence North 07 degrees 36 minutes 11 seconds West 10,218.11 feet to the point of beginning, estimated to contain 805 acres, all as more particularly outlined on a plat on file in the Office of Mineral Resources, Department of Natural Resources. All bearings, distances and coordinates are based on Louisiana Coordinate System of 1927, (North or South Zone), where applicable.


Bidder	Cash	Price/	Rental	Oil	Gas	Other
	Payment	Acre				



TRACT 42039 - Pointe Coupee and St. Landry Parishes, Louisiana

All of the lands now or formerly constituting the beds and bottoms of all water bodies of every nature and description as to which title is vested in the State of Louisiana, together with all islands arising therein and other lands formed by accretion or by reliction, where allowed by law, excepting tax adjudicated lands, and not presently under mineral lease on 2011, situated in Pointe Coupee and St. Landry Parishes, Louisiana, and more particularly described as follows: Beginning at a point on having Coordinates of X = 1,854,824.63 and Y = 775,799.18; thence East 7,379.38 feet to a point having Coordinates of X = 1,862,204.00 and Y= 775,799.18; thence South 27 degrees 27 minutes 04 seconds East 18,451.60 feet to a point having Coordinates of X = 1,870,710.01 and Y = 759,425.13; thence West 7,886.36 feet to a point having Coordinates of X = 1,862,823.65 and Y = 759,425.13; thence North 26 degrees 02 minutes 11 seconds West 18,223.44 feet to the point of beginning, estimated to contain 716 acres, all as more particularly outlined on a plat on file in the Office of Mineral Resources, Department of Natural Resources. All bearings, distances and coordinates are based on Louisiana Coordinate System of 1927, (North or South Zone), where applicable.

Bidder	Cash	Price/	Rental	Oil	Gas	Other
	Payment	Acre				

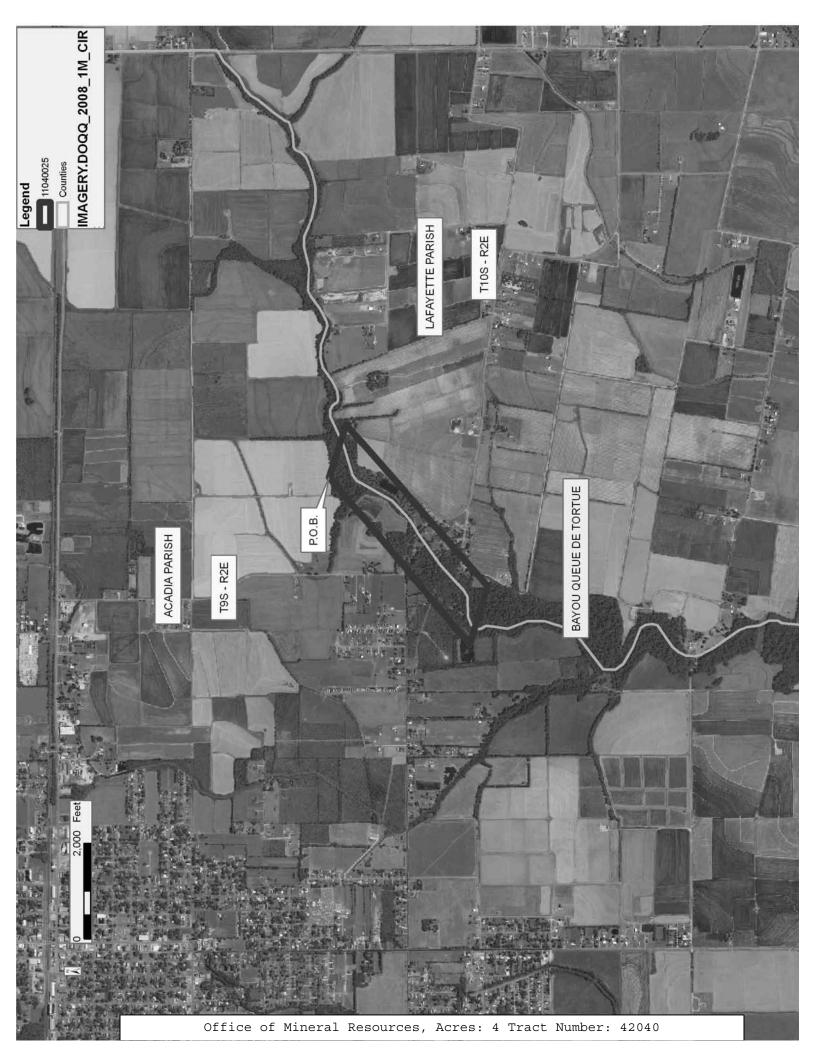


TRACT 42040 - Acadia and Lafayette Parishes, Louisiana

All of the lands now or formerly constituting the beds and bottoms of all water bodies of every nature and description as to which title is vested in the State of Louisiana, together with all islands arising therein and other lands formed by accretion or by reliction, where allowed by law, excepting tax adjudicated lands, and not presently under mineral lease on April 13, 2011, situated in Acadia and Lafayette Parishes, Louisiana, and more particularly described as follows: Beginning at a point having Coordinates of X = 1,714,318.80 and Y = 565,816.35; thence South 72 degrees 15 minutes 02 seconds East 1,145.95 feet to a point having Coordinates of X = 1,715,410.20 and Y = 565,467.00; thence South 48 degrees 48 minutes 48 seconds West 4,463.91 feet to a point having Coordinates of X = 1,712,050.80 and Y = 562,527.45; thence North 72 degrees 47 minutes 45 seconds West 1,267.51 feet to a point having Coordinates of X = 1,710,840.00 and Y = 562,902.35; thence North 50 degrees 02 minutes 56 seconds East 4,538.00 feet to the point of beginning, containing approximately 4 acres, all as more particularly outlined on a plat on file in the Office of Mineral Resources, Department of Natural Resources. All bearings, distances and coordinates are based on Louisiana Coordinate System of 1927, (North or South Zone), where applicable.

Applicant: BELLARD & COMPANY, INC.

Bidder	Cash	Price/	Rental	Oil	Gas	Other
	Payment	Acre				



TRACT 42041 - St. Mary Parish, Louisiana

All of the lands now or formerly constituting the beds and bottoms of all water bodies of every nature and description as to which title is vested in the State of Louisiana, together with all islands arising therein and other lands formed by accretion or by reliction, where allowed by law, excepting tax adjudicated lands, and not presently under mineral lease on 2011, situated in St. Mary Parish, Louisiana, and more particularly described as follows: Beginning at a point having Coordinates of X = 1,897,137.00 and Y = 406,188.00; thence East 18,480.00 feet to a point having Coordinates of X = 1,915,617.00 and Y = 406,188.00; thence South 16,600.00 feet to a point having Coordinates of X = 1,915,617.00 and Y = 389,588.00; thence West 18,480.00 feet to a point having Coordinates of X = 1,897,137.00 and Y = 389,588.00; thence North 16,600.00 feet to the point of beginning, containing approximately 1,308 acres, all as more particularly outlined on a plat on file in the Office of Mineral Resources, Department of Natural Resources. All bearings, distances and coordinates are based on Louisiana Coordinate System of 1927, (North or South Zone), where applicable.

NOTE: The above description of the Tract nominated for lease has been provided and corrected, where required, exclusively by the nomination party. Any mineral lease selected from this Tract and awarded by the Louisiana State Mineral and Energy Board shall be without warranty of any kind, either express, implied, or statutory, including, but not limited to, the implied warranties of merchantability and fitness for a particular purpose. Should the mineral lease awarded by the Louisiana State Mineral and Energy Board be subsequently modified, cancelled or abrogated due to the existence of conflicting leases, operating agreements, private claims or other future obligations or conditions which may affect all or portion of the leased Tract, it shall not relieve the Lessee of obligation to pay any bonus due thereon to the Louisiana State Mineral and Energy Board, nor shall the Louisiana State Mineral and Energy Board be obligated to refund any consideration paid by the Lessor prior to such modification, cancellation, or abrogation, including, but not limited to, bonuses, rentals and royalties.


NOTE: The State of Louisiana does hereby reserve, and this lease shall be subject to, the imprescriptible right of surface use in the nature of a servitude in favor of the Department of Natural Resources, including its Offices and Commissions, for the sole purpose of implementing, constructing, servicing and maintaining approved coastal zone management and/or restoration projects. Utilization of any and all rights derived under this lease by the mineral lessee, its agents, successors or assigns, shall not interfere with nor hinder the reasonable surface use by the Department of Natural Resources, its Offices or Commissions, as herein above reserved.

NOTE: This tract is located in an area designated by the Louisiana Legislature or the Wildlife and Fisheries Commission as a Public Oyster

Seed Ground, Reservation, or area of Calcasieu or Sabine Lake. Proposed projects occurring in these areas will be evaluated on a case by case basis by Louisiana Department of Wildlife & Fisheries. Modifications to proposed project features including, but not limited to, access routes, well sites, flowlines, and appurtenant structures maybe required by the Louisiana Department of Wildlife and Fisheries. In addition, compensatory mitigation will be required to offset unavoidable habitat impacts.

Applicant: PATRICK L. DONOHUE PETROLEUM PROPERTIES, INC.

Bidder	Cash	Price/	Rental	Oil	Gas	Other
	Payment	Acre				



TRACT 42042 - St. Mary Parish, Louisiana

All of the lands now or formerly constituting the beds and bottoms of all water bodies of every nature and description as to which title is vested in the State of Louisiana, together with all islands arising therein and other lands formed by accretion or by reliction, where allowed by law, excepting tax adjudicated lands, and not presently under mineral lease on 2011, situated in St. Mary Parish, Louisiana, particularly described as follows: Beginning at a point having Coordinates of X = 1,915,617.00 and Y = 406,188.00; thence East 18,480.00 feet to a point having Coordinates of X = 1,934,097.00 and Y = 406,188.00; thence South 16,600.00 feet to a point having Coordinates of X = 1,934,097.00 and Y = 389,588.00; thence West 8,277.76 feet to a point on the Eastern boundary of State Lease No. 18614, as amended, having Coordinates of X = 1,925,819.24 and Y = 389,588.00; thence along the boundary of said State Lease No. 18614 the following courses: North 700.17 feet and South 68 degrees 42 minutes 24 seconds West 1,928.09 feet to a point having Coordinates of X = 1,924,022.77 and Y = 389,588.00; thence West 8,405.77 feet to a point having Coordinates of X = 1,915,617.00 and Y = 389,588.00; thence North 16,600.00 feet to the point of beginning, approximately 623 acres, all as more particularly outlined on a plat on file in the Office of Mineral Resources, Department of Natural Resources. All bearings, distances and coordinates are based on Louisiana Coordinate System of 1927, (North or South Zone), where applicable.

NOTE: The above description of the Tract nominated for lease has been provided and corrected, where required, exclusively by the nomination party. Any mineral lease selected from this Tract and awarded by the Louisiana State Mineral and Energy Board shall be without warranty of any kind, either express, implied, or statutory, including, but not limited to, the implied warranties of merchantability and fitness for a particular purpose. Should the mineral lease awarded by the Louisiana State Mineral and Energy Board be subsequently modified, cancelled or abrogated due to the existence of conflicting leases, operating agreements, private claims or other future obligations or conditions which may affect all or any portion of the leased Tract, it shall not relieve the Lessee of obligation to pay any bonus due thereon to the Louisiana State Mineral and Energy Board, nor shall the Louisiana State Mineral and Energy Board be obligated to refund any consideration paid by the Lessor prior to such modification, cancellation, or abrogation, including, but not limited to, bonuses, rentals and royalties.

NOTE: The State of Louisiana does hereby reserve, and this lease shall be subject to, the imprescriptible right of surface use in the nature of a servitude in favor of the Department of Natural Resources, including its Offices and Commissions, for the sole purpose of implementing, constructing, servicing and maintaining approved coastal zone management and/or restoration projects. Utilization of any and all rights derived under this lease by the mineral lessee, its agents, successors or assigns, shall not interfere with nor hinder the reasonable surface use by the Department of Natural Resources, its Offices or Commissions, as herein above reserved.

Applicant: PATRICK L. DONOHUE PETROLEUM PROPERTIES, INC.

Bidder	Cash	Price/	Rental	Oil	Gas	Other
	Payment	Acre				

