#### TRACT 42132 - Claiborne Parish, Louisiana

All of the lands now or formerly constituting the beds and bottoms of all water bodies of every nature and description as to which title is vested in the State of Louisiana, together with all islands arising therein and other lands formed by accretion or by reliction, where allowed by law, excepting tax adjudicated lands, and not presently under mineral lease on in Claiborne Parish, Louisiana, 13, 2011, situated particularly described as follows: Beginning at a point having Coordinates of X = 1,893,214.25 and Y = 847,764.15; thence South 40 degrees 22 minutes seconds West 11,301.10 feet to a point having Coordinates of X = 1,885,892.98 and Y = 839,155.21; thence North 48 degrees 00 minutes 00 seconds West 17,127.88 feet to a point having Coordinates 1,873,164.49 and Y = 850,616.00; thence North 03 degrees 00 minutes 53 East 4,412.11 feet to point having Coordinates а 1,873,396.53 and Y = 855,022.00; thence South 88 degrees 53 minutes 07 seconds East 5,988.96 feet to a point having Coordinates 1,879,384.36 and Y = 854,905.48; thence South 62 degrees 41 minutes 23 seconds East 15,564.85 feet to the point of beginning LESS AND EXCEPT any right, title, and interest in lands owned by and not under lease from the State of Louisiana, on behalf of the Claiborne Parish School Board, situated in Section 16, Township 23 North, Range 5 West, Claiborne Parish, contained within the above described tract, includes only waterbottoms claimed and owned by the state and specifically excludes any land which the state may claim or own and to which the mineral rights are vested in the state), containing approximately 48 acres, all as more particularly outlined on a plat on file in the Office of Mineral Resources, Department of Natural Resources. All bearings, distances and coordinates are based on Louisiana Coordinate System of 1927, (North or South Zone), where applicable.

NOTE: The above description of the Tract nominated for lease has been provided and corrected, where required, exclusively by the nomination party. Any mineral lease selected from this Tract and awarded by the Louisiana State Mineral and Energy Board shall be without warranty of any kind, either express, implied, or statutory, including, but not limited to, the implied warranties of merchantability and fitness for a particular purpose. Should the mineral lease awarded by the Louisiana State Mineral and Energy Board be subsequently modified, cancelled or abrogated due to the existence of conflicting leases, operating agreements, private claims or other future obligations or conditions which may affect all or portion of the leased Tract, it shall not relieve the Lessee of obligation to pay any bonus due thereon to the Louisiana State Mineral and Energy Board, nor shall the Louisiana State Mineral and Energy Board be obligated to refund any consideration paid by the Lessor prior to such modification, cancellation, or abrogation, including, but not limited to, bonuses, rentals and royalties.

Bidder	Cash	Price/	Rental	Oil	Gas	Other
	Payment	Acre				



# TRACT 42133 - Union Parish, Louisiana

All of the lands now or formerly constituting the beds and bottoms of all water bodies of every nature and description as to which title is vested in the State of Louisiana, together with all islands arising therein and other lands formed by accretion or by reliction, where allowed by law, excepting tax adjudicated lands, and not presently under mineral lease on July 13, 2011, situated in Union Parish, Louisiana, and more particularly described as follows: Beginning at a point having Coordinates of X = 1,947,098.31 and Y = 853,864.14; thence South 38 degrees 31 minutes 41 seconds East 11,028.25 feet to a point having Coordinates of 1,953,967.80 and Y = 845,236.71; thence North 89 degrees 57 minutes 58 seconds West 17,538.33 feet to a point having Coordinates of X = 1,936,429.47 and Y = 845,247.10; thence North 00 degrees 32 minutes 17 East 8,773.08 feet to a point having Coordinates of 1,936,511.86 and Y = 854,019.79; thence South 89 degrees 09 minutes 27 seconds East 10,587.59 feet to the point of beginning, (This lease includes only waterbottoms claimed and owned by the state and specifically excludes any School Indemnity land located within the above described tract), containing approximately 14 acres, all as more particularly outlined on a plat on file in the Office of Mineral Resources, Department of Natural Resources. All bearings, distances and coordinates are based on Louisiana Coordinate System of 1927, (North or South Zone), applicable.

NOTE: The above description of the Tract nominated for lease has been provided and corrected, where required, exclusively by the nomination party. Any mineral lease selected from this Tract and awarded by the Louisiana State Mineral and Energy Board shall be without warranty of any kind, either express, implied, or statutory, including, but not limited to, the implied warranties of merchantability and fitness for a particular purpose. Should the mineral lease awarded by the Louisiana State Mineral and Energy Board be subsequently modified, cancelled or abrogated due to the existence of conflicting leases, operating agreements, private claims or other future obligations or conditions which may affect all or any portion of the leased Tract, it shall not relieve the Lessee of the obligation to pay any bonus due thereon to the Louisiana State Mineral and Energy Board, nor shall the Louisiana State Mineral and Energy Board be obligated to refund any consideration paid by the Lessor prior to such modification, cancellation, or abrogation, including, but not limited to, bonuses, rentals and royalties.

Bidder	Cash	Price/	Rental	Oil	Gas	Other
	Payment	Acre				



#### TRACT 42134 - Union Parish, Louisiana

All of the lands now or formerly constituting the beds and bottoms of all water bodies of every nature and description as to which title is vested in the State of Louisiana, together with all islands arising therein and other lands formed by accretion or by reliction, where allowed by law, excepting tax adjudicated lands, and not presently under mineral lease on July 13, 2011, situated in Union Parish, Louisiana, and more particularly described as follows: Beginning at a point having Coordinates of X = 1,995,174.99 and Y = 853,031.07; thence South 35 degrees 00 minutes 00 seconds East 18,480.00 feet to a point having Coordinates of X = 2,005,774.69 and Y = 837,893.14; thence West 18,480.00 feet to a point having Coordinates of X = 1,987,294.69 and Y = 837,893.14; thence North 35 degrees 00 minutes 00 seconds West 18,480.00 feet to a point having Coordinates of X = 1,976,694.99 and Y = 853,031.07; thence East 18,480.00 feet to the point of beginning, (This lease includes only waterbottoms claimed and owned by the state and specifically excludes any School Indemnity land located within the above described tract), containing approximately 50 acres, all as more particularly outlined on a plat on file in the Office of Mineral Resources, Department of Natural Resources. All bearings, distances and coordinates are based on Louisiana Coordinate System of 1927, (North or South Zone), where applicable.

NOTE: The above description of the Tract nominated for lease has been provided and corrected, where required, exclusively by the nomination party. Any mineral lease selected from this Tract and awarded by the Louisiana State Mineral and Energy Board shall be without warranty of any kind, either express, implied, or statutory, including, but not limited to, the implied warranties of merchantability and fitness for a particular purpose. Should the mineral lease awarded by the Louisiana State Mineral and Energy Board be subsequently modified, cancelled or abrogated due to the existence of conflicting leases, operating agreements, private claims or other future obligations or conditions which may affect all or any portion of the leased Tract, it shall not relieve the Lessee of obligation to pay any bonus due thereon to the Louisiana State Mineral and Energy Board, nor shall the Louisiana State Mineral and Energy Board be obligated to refund any consideration paid by the Lessor prior to such modification, cancellation, or abrogation, including, but not limited to, bonuses, rentals and royalties.

Bidder	Cash	Price/	Rental	Oil	Gas	Other
	Payment	Acre				




# TRACT 42135 - Claiborne Parish, Louisiana

All of the lands now or formerly constituting the beds and bottoms of all water bodies of every nature and description as to which title is vested in the State of Louisiana, together with all islands arising therein and other lands formed by accretion or by reliction, where allowed by law, excepting tax adjudicated lands, and not presently under mineral lease on July 13, 2011, situated in Claiborne Parish, Louisiana, and more particularly described as follows: Beginning at a point having Coordinates of X = 1,907,988.59 and Y = 836,622.73; thence South 41 degrees 01 minutes 24 seconds West 11,165.90 feet to a point having Coordinates of X = 1,900,659.67 and Y = 828,198.70; thence North 53 degrees 25 minutes 32 seconds West 18,387.50 feet to a point having Coordinates of X = 1,885,892.98 and Y = 839,155.21; thence North 40 degrees 22 minutes 43 seconds East 12,908.01 feet to a point having Coordinates of 1,894,255.27 and Y = 848,988.27; thence South 48 degrees 00 minutes 00 seconds East 18,480.00 feet to the point of beginning, containing approximately 42 acres, all as more particularly outlined on a plat on file in the Office of Mineral Resources, Department of Natural Resources. All bearings, distances and coordinates are based on Louisiana Coordinate System of 1927, (North or South Zone), where applicable.

NOTE: The above description of the Tract nominated for lease has been provided and corrected, where required, exclusively by the nomination party. Any mineral lease selected from this Tract and awarded by the Louisiana State Mineral and Energy Board shall be without warranty of any kind, either express, implied, or statutory, including, but not limited to, the implied warranties of merchantability and fitness for a particular purpose. Should the mineral lease awarded by the Louisiana State Mineral and Energy Board be subsequently modified, cancelled or abrogated due to the existence of conflicting leases, operating agreements, private claims or other future obligations or conditions which may affect all or any portion of the leased Tract, it shall not relieve the Lessee of the obligation to pay any bonus due thereon to the Louisiana State Mineral and Energy Board, nor shall the Louisiana State Mineral and Energy Board be obligated to refund any consideration paid by the Lessor prior to such modification, cancellation, or abrogation, including, but not limited to, bonuses, rentals and royalties.

Bidder	Cash	Price/	Rental	Oil	Gas	Other
	Payment	Acre				



#### TRACT 42136 - Union Parish, Louisiana

All of the lands now or formerly constituting the beds and bottoms of all water bodies of every nature and description as to which title is vested in the State of Louisiana, together with all islands arising therein and other lands formed by accretion or by reliction, where allowed by law, excepting tax adjudicated lands, and not presently under mineral lease on July 13, 2011, situated in Union Parish, Louisiana, and more particularly described as follows: Beginning at a point having Coordinates of X = 1,953,967.80 and Y = 845,236.71; thence South 35 degrees 00 minutes 00 seconds East 15,039.42 feet to a point having Coordinates of X = 1,962,594.06 and Y = 832,917.13; thence West 18,000.00 feet to a point having Coordinates of X = 1,944,594.06 and Y = 832,917.13; thence North 33 degrees 30 minutes 41 seconds West 14,788.12 feet to a point having Coordinates of X = 1,936,429.47 and Y = 845,247.10; thence South 89 degrees 57 minutes 58 seconds East 17,538.33 feet to the point beginning LESS AND EXCEPT any right, title, and interest in lands owned by and not under lease from the State of Louisiana, on behalf of the Union Parish School Board, situated in Section 16, Township 23 North, Range 3 West, Union Parish, Louisiana, contained within the above described tract, containing approximately 21 acres, all as more particularly outlined on a plat on file in the Office of Mineral Resources, Department of Natural Resources. All bearings, distances and coordinates are based on Louisiana Coordinate System of 1927, (North or South Zone), where applicable.

NOTE: The above description of the Tract nominated for lease has been provided and corrected, where required, exclusively by the nomination party. Any mineral lease selected from this Tract and awarded by the Louisiana State Mineral and Energy Board shall be without warranty of any kind, either express, implied, or statutory, including, but not limited to, the implied warranties of merchantability and fitness for a particular purpose. Should the mineral lease awarded by the Louisiana State Mineral and Energy Board be subsequently modified, cancelled or abrogated due to the existence of conflicting leases, operating agreements, private claims or other future obligations or conditions which may affect all or any portion of the leased Tract, it shall not relieve the Lessee of the obligation to pay any bonus due thereon to the Louisiana State Mineral and Energy Board, nor shall the Louisiana State Mineral and Energy Board be obligated to refund any consideration paid by the Lessor prior to such modification, cancellation, or abrogation, including, but not limited to, bonuses, rentals and royalties.

Bidder	Cash	Price/	Rental	Oil	Gas	Other
	Payment	Acre				




# TRACT 42137 - Union Parish, Louisiana

All of the lands now or formerly constituting the beds and bottoms of all water bodies of every nature and description as to which title is vested in the State of Louisiana, together with all islands arising therein and other lands formed by accretion or by reliction, where allowed by law, excepting tax adjudicated lands, and not presently under mineral lease on July 13, 2011, situated in Union Parish, Louisiana, and more particularly described as follows: Beginning at a point having Coordinates of X = 2,005,774.69 and Y = 837,893.14; thence South 35 degrees 00 minutes 00 seconds East 18,480.00 feet to a point having Coordinates of X = 2,016,374.38 and Y = 822,755.21; thence West 18,480.00 feet to a point having Coordinates of X = 1,997,894.38 and Y = 822,755.21; thence North 35 degrees 00 minutes 00 seconds West 18,480.00 feet to a point having Coordinates of X = 1,987,294.69 and Y = 837,893.14; thence East 18,480.00 feet to the point of beginning, containing approximately 53 acres, all as more particularly outlined on a plat on file in the Office of Mineral Resources, Department of Natural Resources. All bearings, distances and coordinates are based on Louisiana Coordinate System of 1927, (North or South Zone), where applicable.

NOTE: The above description of the Tract nominated for lease has been provided and corrected, where required, exclusively by the nomination party. Any mineral lease selected from this Tract and awarded by the Louisiana State Mineral and Energy Board shall be without warranty of any kind, either express, implied, or statutory, including, but not limited to, the implied warranties of merchantability and fitness for a particular purpose. Should the mineral lease awarded by the Louisiana State Mineral and Energy Board be subsequently modified, cancelled or abrogated due to the existence of conflicting leases, operating agreements, private claims or other future obligations or conditions which may affect all or any portion of the leased Tract, it shall not relieve the Lessee of the obligation to pay any bonus due thereon to the Louisiana State Mineral and Energy Board, nor shall the Louisiana State Mineral and Energy Board be obligated to refund any consideration paid by the Lessor prior to such modification, cancellation, or abrogation, including, but not limited to, bonuses, rentals and royalties.

Bidder	Cash	Price/	Rental	Oil	Gas	Other
	Payment	Acre				



# TRACT 42138 - Claiborne Parish, Louisiana

All of the lands now or formerly constituting the beds and bottoms of all water bodies of every nature and description as to which title is vested in the State of Louisiana, together with all islands arising therein and other lands formed by accretion or by reliction, where allowed by law, excepting tax adjudicated lands, and not presently under mineral lease on July 13, 2011, situated in Claiborne Parish, Louisiana, and more particularly described as follows: Beginning at a point having Coordinates of X = 1,923,126.52 and Y = 826,023.04; thence South 44 degrees 40 minutes 59 seconds West 10,776.40 feet to a point having Coordinates of X = 1,915,548.70 and Y = 818,360.95; thence North 56 degrees 32 minutes 45 seconds West 17,845.58 feet to a point having Coordinates of X = 1,900,659.67 and Y = 828,198.70; thence North 41 degrees 01 minutes 24 East 11,165.90 feet to a point having Coordinates of 1,907,988.59 and Y = 836,622.73; thence South 55 degrees 00 minutes 00 seconds East 18,480.00 feet to the point of beginning, containing approximately 44 acres, all as more particularly outlined on a plat on file in the Office of Mineral Resources, Department of Natural Resources. All bearings, distances and coordinates are based on Louisiana Coordinate System of 1927, (North or South Zone), where applicable.

NOTE: The above description of the Tract nominated for lease has been provided and corrected, where required, exclusively by the nomination party. Any mineral lease selected from this Tract and awarded by the Louisiana State Mineral and Energy Board shall be without warranty of any kind, either express, implied, or statutory, including, but not limited to, the implied warranties of merchantability and fitness for a particular purpose. Should the mineral lease awarded by the Louisiana State Mineral and Energy Board be subsequently modified, cancelled or abrogated due to the existence of conflicting leases, operating agreements, private claims or other future obligations or conditions which may affect all or any portion of the leased Tract, it shall not relieve the Lessee of the obligation to pay any bonus due thereon to the Louisiana State Mineral and Energy Board, nor shall the Louisiana State Mineral and Energy Board be obligated to refund any consideration paid by the Lessor prior to such modification, cancellation, or abrogation, including, but not limited to, bonuses, rentals and royalties.

Bidder	Cash	Price/	Rental	Oil	Gas	Other
	Payment	Acre				




# TRACT 42139 - Union Parish, Louisiana

All of the lands now or formerly constituting the beds and bottoms of all water bodies of every nature and description as to which title is vested in the State of Louisiana, together with all islands arising therein and other lands formed by accretion or by reliction, where allowed by law, excepting tax adjudicated lands, and not presently under mineral lease on July 13, 2011, situated in Union Parish, Louisiana, and more particularly described as follows: Beginning at a point having Coordinates of X = 1,957,446.36 and Y = 832,917.13; thence South 35 degrees 00 minutes 00 seconds East 18,480.00 feet to a point having Coordinates of 1,968,046.05 and Y = 817,779.20; thence North 89 degrees 43 minutes 32 seconds West 18,003.53 feet to a point having Coordinates of X = 1,950,042.72 and Y = 817,865.48; thence North 35 degrees 08 minutes 44 seconds West 18,407.48 feet to a point having Coordinates of 1,939,446.36 and Y = 832,917.13; thence East 18,000.00 feet to the point of beginning, (This lease includes only waterbottoms claimed and owned by the state and specifically excludes any land which the state may claim or own and to which the mineral rights are vested in the state), containing approximately 39 acres, all as more particularly outlined on a plat on file in the Office of Mineral Resources, Department of Natural Resources. All bearings, distances and coordinates are based on Louisiana Coordinate System of 1927, (North or South Zone), where applicable.

NOTE: The above description of the Tract nominated for lease has been provided and corrected, where required, exclusively by the nomination party. Any mineral lease selected from this Tract and awarded by the Louisiana State Mineral and Energy Board shall be without warranty of any kind, either express, implied, or statutory, including, but not limited to, the implied warranties of merchantability and fitness for a particular purpose. Should the mineral lease awarded by the Louisiana State Mineral and Energy Board be subsequently modified, cancelled or abrogated due to the existence of conflicting leases, operating agreements, private claims or other future obligations or conditions which may affect all or any portion of the leased Tract, it shall not relieve the Lessee of the obligation to pay any bonus due thereon to the Louisiana State Mineral and Energy Board, nor shall the Louisiana State Mineral and Energy Board be obligated to refund any consideration paid by the Lessor prior to such modification, cancellation, or abrogation, including, but not limited to, bonuses, rentals and royalties.

Bidder	Cash	Price/	Rental	Oil	Gas	Other
	Payment	Acre				



#### TRACT 42140 - Claiborne and Union Parishes, Louisiana

All of the lands now or formerly constituting the beds and bottoms of all water bodies of every nature and description as to which title is vested in the State of Louisiana, together with all islands arising therein and other lands formed by accretion or by reliction, where allowed by law, excepting tax adjudicated lands, and not presently under mineral lease on July 13, 2011, situated in Claiborne and Union Parishes, Louisiana, and more particularly described as follows: Beginning at a point having Coordinates of X = 1,931,552.85 and Y = 817,619.40; thence South 8,498.45 feet to a point having Coordinates of X = 1,931,552.85 and Y = 809,120.95; thence North 60 degrees 00 minutes 00 seconds West 18,480.00 feet to a point having Coordinates of X = 1,915,548.70 and Y = 818,360.95; thence North 44 degrees 40 minutes 59 seconds East 10,776.40 feet to a point having Coordinates of X = 1,923,126.52 and Y = 826,023.04; thence South 45 degrees 04 minutes 38 seconds East 11,900.60 feet to the point of beginning, containing approximately 47 acres, all as more particularly outlined on a plat on file in the Office of Mineral Resources, Department of Natural Resources. All bearings, distances and coordinates are based on Louisiana Coordinate System of 1927, (North or South Zone), where applicable.

NOTE: The above description of the Tract nominated for lease has been provided and corrected, where required, exclusively by the nomination party. Any mineral lease selected from this Tract and awarded by the Louisiana State Mineral and Energy Board shall be without warranty of any kind, either express, implied, or statutory, including, but not limited to, the implied warranties of merchantability and fitness for a particular purpose. Should the mineral lease awarded by the Louisiana State Mineral and Energy Board be subsequently modified, cancelled or abrogated due to the existence of conflicting leases, operating agreements, private claims or other future obligations or conditions which may affect all or any portion of the leased Tract, it shall not relieve the Lessee of the obligation to pay any bonus due thereon to the Louisiana State Mineral and Energy Board, nor shall the Louisiana State Mineral and Energy Board be obligated to refund any consideration paid by the Lessor prior to such modification, cancellation, or abrogation, including, but not limited to, bonuses, rentals and royalties.

Bidder	Cash	Price/	Rental	Oil	Gas	Other
	Payment	Acre				



# TRACT 42141 - Union Parish, Louisiana

All of the lands now or formerly constituting the beds and bottoms of all water bodies of every nature and description as to which title is vested in the State of Louisiana, together with all islands arising therein and other lands formed by accretion or by reliction, where allowed by law, excepting tax adjudicated lands, and not presently under mineral lease on July 13, 2011, situated in Union Parish, Louisiana, and more particularly described as follows: Beginning at a point having Coordinates of X = 2,020,767.25 and Y = 822,755.21; thence South 35 degrees 00 minutes 00 seconds East 18,480.00 feet to a point having Coordinates of X = 2,031,366.94 and Y = 807,617.28; thence West 18,480.00 feet to a point having Coordinates of X = 2,012,886.94 and Y = 807,617.28; thence North 35 degrees 00 minutes 00 seconds West 18,480.00 feet to a point having Coordinates of X = 2,002,287.25 and Y = 822,755.21; thence East 18,480.00 feet to the point of beginning, containing approximately 33 acres, all as more particularly outlined on a plat on file in the Office of Mineral Resources, Department of Natural Resources. All bearings, distances and coordinates are based on Louisiana Coordinate System of 1927, (North or South Zone), where applicable.

NOTE: The above description of the Tract nominated for lease has been provided and corrected, where required, exclusively by the nomination party. Any mineral lease selected from this Tract and awarded by the Louisiana State Mineral and Energy Board shall be without warranty of any kind, either express, implied, or statutory, including, but not limited to, the implied warranties of merchantability and fitness for a particular purpose. Should the mineral lease awarded by the Louisiana State Mineral and Energy Board be subsequently modified, cancelled or abrogated due to the existence of conflicting leases, operating agreements, private claims or other future obligations or conditions which may affect all or any portion of the leased Tract, it shall not relieve the Lessee of the obligation to pay any bonus due thereon to the Louisiana State Mineral and Energy Board, nor shall the Louisiana State Mineral and Energy Board be obligated to refund any consideration paid by the Lessor prior to such modification, cancellation, or abrogation, including, but not limited to, bonuses, rentals and royalties.

Bidder	Cash	Price/	Rental	Oil	Gas	Other
	Payment	Acre				

