TRACT 42172 - Jefferson Davis and Vermilion Parishes, Louisiana

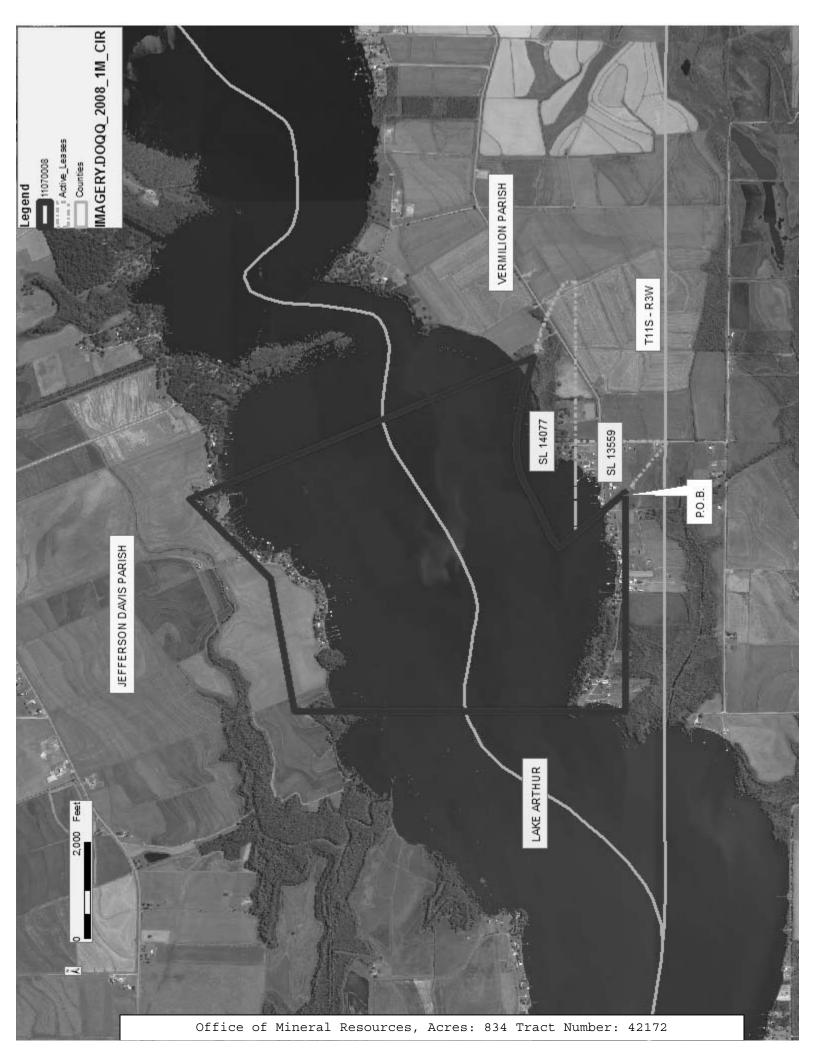
All of the lands now or formerly constituting the beds and bottoms of all water bodies of every nature and description as to which title is vested in the State of Louisiana, together with all islands arising therein and other lands formed by accretion or by reliction, where allowed by law, excepting tax adjudicated lands, and not presently under mineral lease on July 13, 2011, situated in Jefferson Davis and Vermilion Parishes, Louisiana, and more particularly described as follows: Beginning at a point having Coordinates of X = 1,564,820.01 and Y = 501,860.00; thence West 4,551.85 feet to a point having Coordinates of X = 1,560,268.15 and Y= 501,860.00; thence North 6,902.56 feet to a point having Coordinates of X = 1,560,268.15 and Y = 508,762.56; thence North 79 degrees 51 minutes 50 seconds East 2,818.03 feet to a point having Coordinates 1,563,042.20 and Y = 509,258.50; thence North 44 degrees 12 minutes 2,349.31 feet to point having Coordinates East а 1,564,680.32 and Y = 510,942.48; thence South 22 degrees 24 minutes 12 East 7,758.49 feet to a point having Coordinates of 1,567,637.28 and Y = 503,769.58; thence along an arc to the left having a radius of 9,000.00 feet and a center located at X = 1,564,871.64 and Y =495,205.04 to a point having Coordinates of X = 1,566,144.22 and Y =504,114.62; thence along an arc to the left having a radius of 2,000.00 feet and a center located at X = 1,565,824.81 and Y = 502,140.29 to a point having Coordinates of X = 1,565,071.09 and Y = 503,992.83; thence along an arc to the right having a radius of 10,000.00 feet and a center located at X = 1,560,097.09 and Y = 512,668.04 to a point having Coordinates of X = 1,564,026.01 and Y = 503,472.20; thence along an arc to the left having a radius of 1,000.00 feet and a center located at X = 1,564,397.69 and Y = 502,543.84 to a point having Coordinates of X = 1,563,675.00 and Y = 503,235.01; thence South 39 degrees 47 minutes 06 seconds East 1,789.33 feet to the Point of Beginning, approximately 834 acres, all as more particularly outlined on a plat on file in the Office of Mineral Resources, Department of Natural Resources. All bearings, distances and coordinates are based on Louisiana Coordinate System of 1927, (North or South Zone), where applicable.

NOTE: The above description of the Tract nominated for lease has been provided and corrected, where required, exclusively by the nomination party. Any mineral lease selected from this Tract and awarded by the Louisiana State Mineral and Energy Board shall be without warranty of any kind, either express, implied, or statutory, including, but not limited to, the implied warranties of merchantability and fitness for a particular purpose. Should the mineral lease awarded by the Louisiana State Mineral and Energy Board be subsequently modified, cancelled or abrogated due to the existence of conflicting leases, operating agreements, private claims or other future obligations or conditions which may affect all or any portion of the leased Tract, it shall not relieve the Lessee of the obligation to pay any bonus due thereon to the Louisiana State Mineral and Energy Board, nor shall the Louisiana State Mineral and Energy Board be obligated to refund any consideration paid by the Lessor prior to such

modification, cancellation, or abrogation, including, but not limited to, bonuses, rentals and royalties.

Applicant: ACL ENERGY COMPANY

Bidder	Cash	Price/	Rental	Oil	Gas	Other
	Payment	Acre				



TRACT 42173 - Cameron Jefferson Davis and Vermilion Parishes, Louisiana

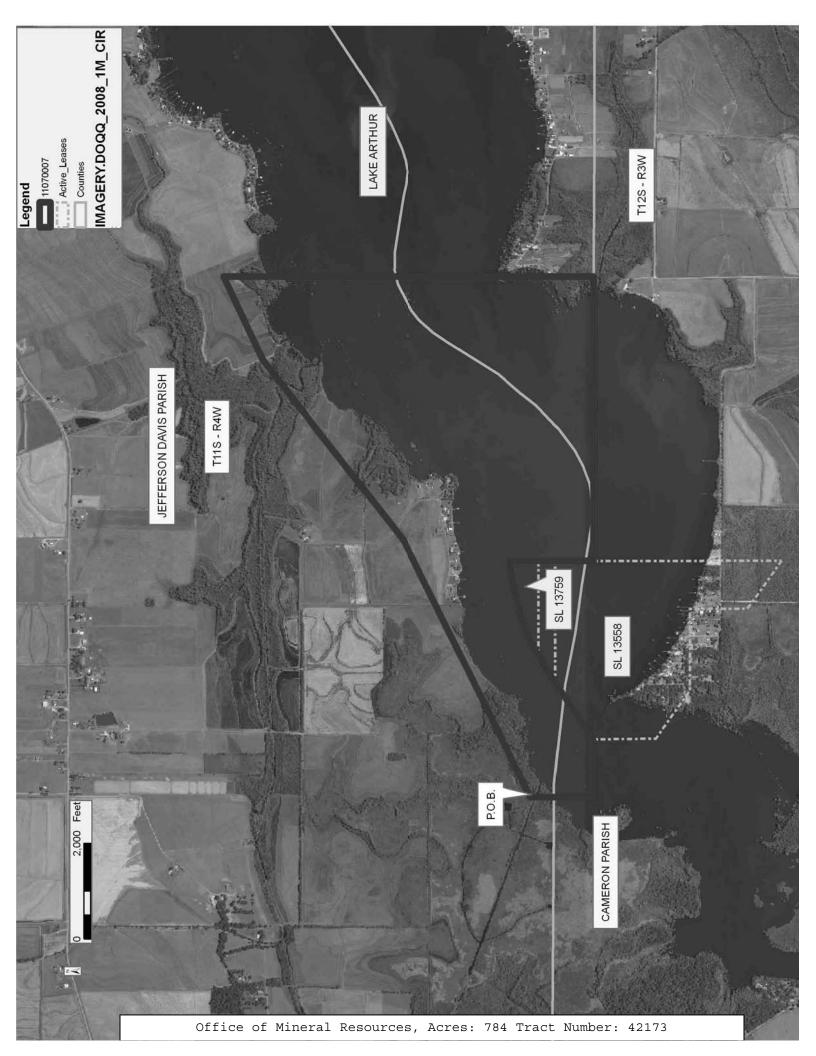
All of the lands now or formerly constituting the beds and bottoms of all water bodies of every nature and description as to which title is vested in the State of Louisiana, together with all islands arising therein and other lands formed by accretion or by reliction, where allowed by law, excepting tax adjudicated lands, and not presently under mineral lease on July 13, 2011, situated in Cameron Jefferson Davis and Vermilion Parishes, Louisiana, and more particularly described as follows: Beginning at a point having Coordinates X = 1,549,431.28 and Y = 502,373.89; thence North 63 degrees 39 minutes 34 seconds East 5,970.40 feet to point having Coordinates of X = 1,554,781.78 and Y = 505,022.99; thence North 51 degrees 59 minutes 50 seconds East 4,746.09 feet to point Coordinates of X = 1,558,521.61 and Y = 507,945.16; thence North 64 minutes 12 seconds East 1,928.36 feet to point having Coordinates of X = 1,560,268.15 and Y = 508,762.56; thence South 6,902.56 feet to a point having Coordinates of X = 1,560,268.15 and Y = 501,860.00; thence South 800.00 feet to a point having Coordinates of X = 1,560,268.15and Y = 501,060.00; thence West 5,917.61 feet to a point having Coordinates of X = 1,554,350.54 and Y = 501,060.00; thence along the boundary of SL 13759, as amended the following courses: North 1,747.52 feet to a point having Coordinates of X = 1,554,350.54 and Y = 502,807.52; South 83 degrees 07 minutes 51 seconds West 336.70 feet to a point having Coordinates of X = 1,554,016.26 and Y = 502,767.25; South 77 degrees 38 minutes 50 seconds West 405.42 feet to a point having Coordinates of X = 1,553,620.22 and Y = 502,680.52; South 74 degrees 50 minutes 51 seconds West 508.17 feet to a point having Coordinates of X = 1,553,129.72 and Y =502,547.69; South 70 degrees 03 minutes 40 seconds West 283.74 feet to a point having Coordinates of X = 1,552,862.99 and Y = 502,450.93; South 63 degrees 36 minutes 08 seconds West 413.50 feet to a point having Coordinates of X = 1,552,492.61 and Y = 502,267.09; South 60 degrees 33 minutes 12 seconds West 136.46 feet to a point having Coordinates of X = 1,552,373.77 and Y = 502,200.00; thence South 58 degrees 28 minutes 10 seconds West 669.27 feet to a point having Coordinates of X = 1,551,803.31and Y = 501,850.00; thence along the boundary of SL 13558, as amended the following courses: South 57 degrees 04 minutes 29 seconds West 194.26 feet to a point having Coordinates of X = 1,551,640.25 and Y = 501,744.41; South 55 degrees 48 minutes 35 seconds West 597.82 feet to a point having Coordinates of X = 1,551,145.75 and Y = 501,408.47; South 56 degrees 57 minutes 45 seconds 613.70 feet to a point having Coordinates of X = 1,550,631.28 and Y = 501,073.89; thence West 1,200.00 feet to a point having Coordinates of X = 1,549,431.28 and Y = 501,073.89; thence North 1,300.00 feet to the Point of Beginning, containing approximately 784 acres, all as more particularly outlined on a plat on file in the Office of Mineral Resources, Department of Natural Resources. All bearings, distances and coordinates are based on Louisiana Coordinate System of 1927, (North or South Zone), where applicable.

NOTE: The above description of the Tract nominated for lease has been provided and corrected, where required, exclusively by the nomination

party. Any mineral lease selected from this Tract and awarded by the Louisiana State Mineral and Energy Board shall be without warranty of any kind, either express, implied, or statutory, including, but not limited to, the implied warranties of merchantability and fitness for a particular purpose. Should the mineral lease awarded by the Louisiana State Mineral and Energy Board be subsequently modified, cancelled or abrogated due to the existence of conflicting leases, operating agreements, private claims or other future obligations or conditions which may affect all or any portion of the leased Tract, it shall not relieve the Lessee of the obligation to pay any bonus due thereon to the Louisiana State Mineral and Energy Board, nor shall the Louisiana State Mineral and Energy Board be obligated to refund any consideration paid by the Lessor prior to such modification, cancellation, or abrogation, including, but not limited to, bonuses, rentals and royalties.

Applicant: ACL ENERGY COMPANY

Bidder	Cash	Price/	Rental	Oil	Gas	Other
	Payment	Acre				



TRACT 42174 - Vermilion Parish, Louisiana

All of the lands now or formerly constituting the beds and bottoms of all water bodies of every nature and description as to which title is vested in the State of Louisiana, together with all islands arising therein and other lands formed by accretion or by reliction, where allowed by law, excepting tax adjudicated lands, and not presently under mineral lease on July 13, 2011, situated in Vermilion Parish, Louisiana, particularly described as follows: Beginning at a point having Coordinates of X = 1,734,580.00 and Y = 472,214.64; thence East 18,480.00 feet to a point having Coordinates of X = 1,753,060.00 and Y = 472,214.64; thence South 18,480.00 feet to a point having Coordinates of X = 1,753,060.00 and Y = 453,734.64; thence West 18,480.00 feet to a point having Coordinates of X = 1,734,580.00 and Y = 453,734.64; thence North 18,480.00 feet to the point of beginning, containing approximately 138 acres, all as more particularly outlined on a plat on file in the Office of Mineral Resources, Department of Natural Resources. All bearings, distances and coordinates are based on Louisiana Coordinate System of 1927, (North or South Zone), where applicable.

NOTE: The above description of the Tract nominated for lease has been provided and corrected, where required, exclusively by the nomination party. Any mineral lease selected from this Tract and awarded by the Louisiana State Mineral and Energy Board shall be without warranty of any kind, either express, implied, or statutory, including, but not limited to, the implied warranties of merchantability and fitness for a particular purpose. Should the mineral lease awarded by the Louisiana State Mineral and Energy Board be subsequently modified, cancelled or abrogated due to the existence of conflicting leases, operating agreements, private claims or other future obligations or conditions which may affect all or any portion of the leased Tract, it shall not relieve the Lessee of obligation to pay any bonus due thereon to the Louisiana State Mineral and Energy Board, nor shall the Louisiana State Mineral and Energy Board be obligated to refund any consideration paid by the Lessor prior to such modification, cancellation, or abrogation, including, but not limited to, bonuses, rentals and royalties.

Bidder	Cash	Price/	Rental	Oil	Gas	Other
	Payment	Acre				




TRACT 42175 - Iberia and Vermilion Parishes, Louisiana

All of the lands now or formerly constituting the beds and bottoms of all water bodies of every nature and description as to which title is vested in the State of Louisiana, together with all islands arising therein and other lands formed by accretion or by reliction, where allowed by law, excepting tax adjudicated lands, and not presently under mineral lease on July 13, 2011, situated in Iberia and Vermilion Parishes, Louisiana, and more particularly described as follows: Beginning at a point having Coordinates of X = 1,774,000.00 and Y = 471,400.00; thence East 18,480.00 feet to a point having Coordinates of X = 1,792,480.00 and Y = 471,400.00; thence South 18,480.00 feet to a point having Coordinates of X = 1,792,480.00 and Y = 452,920.00; thence West 18,480.00 feet to a point having Coordinates of X = 1,774,000.00 and Y = 452,920.00; thence North 18,480.00 feet to the point of beginning, containing approximately 70 acres, all as more particularly outlined on a plat on file in the Office of Mineral Resources, Department of Natural Resources. All bearings, distances and coordinates are based on Louisiana Coordinate System of 1927, (North or South Zone), where applicable.

NOTE: The above description of the Tract nominated for lease has been provided and corrected, where required, exclusively by the nomination party. Any mineral lease selected from this Tract and awarded by the Louisiana State Mineral and Energy Board shall be without warranty of any kind, either express, implied, or statutory, including, but not limited to, the implied warranties of merchantability and fitness for a particular purpose. Should the mineral lease awarded by the Louisiana State Mineral and Energy Board be subsequently modified, cancelled or abrogated due to the existence of conflicting leases, operating agreements, private claims or other future obligations or conditions which may affect all or any portion of the leased Tract, it shall not relieve the Lessee of obligation to pay any bonus due thereon to the Louisiana State Mineral and Energy Board, nor shall the Louisiana State Mineral and Energy Board be obligated to refund any consideration paid by the Lessor prior to such modification, cancellation, or abrogation, including, but not limited to, bonuses, rentals and royalties.

Bidder	Cash	Price/	Rental	Oil	Gas	Other
	Payment	Acre				



TRACT 42176 - Cameron Parish, Louisiana

All of the lands now or formerly constituting the beds and bottoms of all water bodies of every nature and description as to which title is vested in the State of Louisiana, together with all islands arising therein and other lands formed by accretion or by reliction, where allowed by law, excepting tax adjudicated lands, and not presently under mineral lease on 2011, situated in Cameron Parish, Louisiana, particularly described as follows: Beginning at a point having Coordinates of X = 1,550,600.00 and Y = 474,000.00; thence South 1,700.00 feet to a point having Coordinates of X = 1,550,600.00 and Y = 472,300.00; thence West 2,400.00 feet to a point having Coordinates of X = 1,548,200.00 and Y= 472,300.00 thence North 1,700.00 feet to a point having Coordinates of X = 1,548,200.00 and Y = 474,000.00; thence East 2,400.00 feet to the Point of Beginning, containing approximately 74 acres, all as more particularly outlined on a plat on file in the Office of Mineral Resources, Department of Natural Resources. All bearings, distances and coordinates are based on Louisiana Coordinate System of 1927, (North or South Zone), applicable.

NOTE: The above description of the Tract nominated for lease has been provided and corrected, where required, exclusively by the nomination party. Any mineral lease selected from this Tract and awarded by the Louisiana State Mineral and Energy Board shall be without warranty of any kind, either express, implied, or statutory, including, but not limited to, the implied warranties of merchantability and fitness for a particular purpose. Should the mineral lease awarded by the Louisiana State Mineral and Energy Board be subsequently modified, cancelled or abrogated due to the existence of conflicting leases, operating agreements, private claims or other future obligations or conditions which may affect all or any portion of the leased Tract, it shall not relieve the Lessee of obligation to pay any bonus due thereon to the Louisiana State Mineral and Energy Board, nor shall the Louisiana State Mineral and Energy Board be obligated to refund any consideration paid by the Lessor prior to such modification, cancellation, or abrogation, including, but not limited to, bonuses, rentals and royalties.

Applicant: AQUARIUS PETROLEUM COMPANY

	Bidder	Cash	Price/	Rental	Oil	Gas	Other
		Payment	Acre				
Ī							
Ţ							
ļ							
ł							
		1		1	I	1	




TRACT 42177 - Cameron Parish, Louisiana

All of the lands now or formerly constituting the beds and bottoms of all water bodies of every nature and description as to which title is vested in the State of Louisiana, together with all islands arising therein and other lands formed by accretion or by reliction, where allowed by law, excepting tax adjudicated lands, and not presently under mineral lease on 2011, situated in Cameron Parish, Louisiana, particularly described as follows: Beginning at a point having Coordinates of X = 1,550,600.00 and Y = 474,000.00; thence East 2,100.00 feet to a point having Coordinates of X = 1,552,700.00 and Y = 474,000.00; thence South 1,700.00 feet to a point having Coordinates of X = 1,552,700.00 and Y = 472,300.00 thence West 2,100.00 feet to a point having Coordinates of X = 1,550,600.00 and Y = 472,300.00; thence North 1,700.00 feet to the Point of Beginning, containing approximately 64 acres, all as more particularly outlined on a plat on file in the Office of Mineral Resources, Department of Natural Resources. All bearings, distances and coordinates are based on Louisiana Coordinate System of 1927, (North or South Zone), where applicable.

NOTE: The above description of the Tract nominated for lease has been provided and corrected, where required, exclusively by the nomination party. Any mineral lease selected from this Tract and awarded by the Louisiana State Mineral and Energy Board shall be without warranty of any kind, either express, implied, or statutory, including, but not limited to, the implied warranties of merchantability and fitness for a particular purpose. Should the mineral lease awarded by the Louisiana State Mineral and Energy Board be subsequently modified, cancelled or abrogated due to the existence of conflicting leases, operating agreements, private claims or other future obligations or conditions which may affect all or any portion of the leased Tract, it shall not relieve the Lessee of obligation to pay any bonus due thereon to the Louisiana State Mineral and Energy Board, nor shall the Louisiana State Mineral and Energy Board be obligated to refund any consideration paid by the Lessor prior to such modification, cancellation, or abrogation, including, but not limited to, bonuses, rentals and royalties.

Applicant: AQUARIUS PETROLEUM COMPANY

Bidder	Cash	Price/	Rental	Oil	Gas	Other
	Payment	Acre				



TRACT 42178 - Cameron Parish, Louisiana

All of the lands now or formerly constituting the beds and bottoms of all water bodies of every nature and description as to which title is vested in the State of Louisiana, together with all islands arising therein and other lands formed by accretion or by reliction, where allowed by law, excepting tax adjudicated lands, and not presently under mineral lease on in Cameron Parish, Louisiana, 2011, situated particularly described as follows: Beginning at a point having Coordinates of X = 1,554,900.00 and Y = 473,500.00; thence South 2,000.00 feet to a point having Coordinates of X = 1,554,900.00 and Y = 471,500.00; thence North 72 degrees 21 minutes 00 seconds West 2,308.68 feet to a point having Coordinates of X = 1,552,700.00 and Y = 472,200.00 thence North 1,300.00 feet to a point having Coordinates of X = 1,552,700.00 and Y =473,500.00; thence East 2,200.00 feet to the Point of containing approximately 71 acres, all as more particularly outlined on a plat on file in the Office of Mineral Resources, Department of Natural Resources. All bearings, distances and coordinates are based on Louisiana Coordinate System of 1927, (North or South Zone), where applicable.

NOTE: The above description of the Tract nominated for lease has been provided and corrected, where required, exclusively by the nomination party. Any mineral lease selected from this Tract and awarded by the Louisiana State Mineral and Energy Board shall be without warranty of any kind, either express, implied, or statutory, including, but not limited to, the implied warranties of merchantability and fitness for a particular purpose. Should the mineral lease awarded by the Louisiana State Mineral and Energy Board be subsequently modified, cancelled or abrogated due to the existence of conflicting leases, operating agreements, private claims or other future obligations or conditions which may affect all or any portion of the leased Tract, it shall not relieve the Lessee of obligation to pay any bonus due thereon to the Louisiana State Mineral and Energy Board, nor shall the Louisiana State Mineral and Energy Board be obligated to refund any consideration paid by the Lessor prior to such modification, cancellation, or abrogation, including, but not limited to, bonuses, rentals and royalties.

Applicant: AQUARIUS PETROLEUM COMPANY

Bidder	Cash	Price/	Rental	Oil	Gas	Other
	Payment	Acre				




TRACT 42179 - Vermilion Parish, Louisiana

All of the lands now or formerly constituting the beds and bottoms of all water bodies of every nature and description as to which title is vested in the State of Louisiana, together with all islands arising therein and other lands formed by accretion or by reliction, where allowed by law, excepting tax adjudicated lands, and not presently under mineral lease on July 13, 2011, situated in Vermilion Parish, Louisiana, particularly described as follows: Beginning at a point having Coordinates of X = 1,738,000.00 and Y = 453,734.64; thence East 18,480.00 feet to a point having Coordinates of X = 1,756,480.00 and Y = 453,734.64; thence South 18,480.00 feet to a point having Coordinates of X = 1,756,480.00 and Y = 435,254.64; thence West 18,480.00 feet to a point having Coordinates of X = 1,738,000.00 and Y = 435,254.64; thence North 18,480.00 feet to the point of beginning, (this tract includes only waterbottoms claimed and owned by the state and specifically excludes any land which the state may claim or own and to which the mineral rights are vested in the state), containing approximately 201 acres, all as more particularly outlined on a plat on file in the Office of Mineral Resources, Department of Natural Resources. All bearings, distances and coordinates are based on Louisiana Coordinate System of 1927, (North or South Zone), where applicable.

NOTE: The above description of the Tract nominated for lease has been provided and corrected, where required, exclusively by the nomination party. Any mineral lease selected from this Tract and awarded by the Louisiana State Mineral and Energy Board shall be without warranty of any kind, either express, implied, or statutory, including, but not limited to, the implied warranties of merchantability and fitness for a particular purpose. Should the mineral lease awarded by the Louisiana State Mineral and Energy Board be subsequently modified, cancelled or abrogated due to the existence of conflicting leases, operating agreements, private claims or other future obligations or conditions which may affect all or any portion of the leased Tract, it shall not relieve the Lessee of obligation to pay any bonus due thereon to the Louisiana State Mineral and Energy Board, nor shall the Louisiana State Mineral and Energy Board be obligated to refund any consideration paid by the Lessor prior to such modification, cancellation, or abrogation, including, but not limited to, bonuses, rentals and royalties.

Bidder	Cash	Price/	Rental	Oil	Gas	Other
	Payment	Acre				




TRACT 42180 - Vermilion Parish, Louisiana

All of the lands now or formerly constituting the beds and bottoms of all water bodies of every nature and description as to which title is vested in the State of Louisiana, together with all islands arising therein and other lands formed by accretion or by reliction, where allowed by law, excepting tax adjudicated lands, and not presently under mineral lease on July 13, 2011, situated in Vermilion Parish, Louisiana, particularly described as follows: Beginning at a point having Coordinates of X = 1,734,580.00 and Y = 435,254.64; thence East 18,480.00 feet to a point having Coordinates of X = 1,753,060.00 and Y = 435,254.64; thence South 18,480.00 feet to a point having Coordinates of X = 1,753,060.00 and Y = 416,774.64; thence West 18,480.00 feet to a point having Coordinates of X = 1,734,580.00 and Y = 416,774.64; thence North 18,480.00 feet to the point of beginning, (this tract includes only waterbottoms claimed and owned by the state and specifically excludes any land which the state may claim or own and to which the mineral rights are vested in the state), containing approximately 245 acres, LESS AND EXCEPT any portion of the above described boundary that may lie within the boundaries of State Lease No. 2412, as amended, all as more particularly outlined on a plat on file in the Office of Mineral Resources, Department of Natural Resources. All bearings, distances and coordinates are based on Louisiana Coordinate System of 1927, (North or South Zone), where applicable.

NOTE: The above description of the Tract nominated for lease has been provided and corrected, where required, exclusively by the nomination party. Any mineral lease selected from this Tract and awarded by the Louisiana State Mineral and Energy Board shall be without warranty of any kind, either express, implied, or statutory, including, but not limited to, the implied warranties of merchantability and fitness for a particular purpose. Should the mineral lease awarded by the Louisiana State Mineral and Energy Board be subsequently modified, cancelled or abrogated due to the existence of conflicting leases, operating agreements, private claims or other future obligations or conditions which may affect all or any portion of the leased Tract, it shall not relieve the Lessee of the obligation to pay any bonus due thereon to the Louisiana State Mineral and Energy Board, nor shall the Louisiana State Mineral and Energy Board be obligated to refund any consideration paid by the Lessor prior to such modification, cancellation, or abrogation, including, but not limited to, bonuses, rentals and royalties.

Department of Natural Resources, its Offices or Commissions, as herein above reserved.

Bidder	Cash	Price/	Rental	Oil	Gas	Other
	Payment	Acre				



TRACT 42181 - Vermilion Parish, Louisiana

All of the lands now or formerly constituting the beds and bottoms of all water bodies of every nature and description as to which title is vested in the State of Louisiana, together with all islands arising therein and other lands formed by accretion or by reliction, where allowed by law, excepting tax adjudicated lands, and not presently under mineral lease on 2011, situated in Vermilion Parish, Louisiana, particularly described as follows: Beginning at a point having Coordinates of X = 1,732,586.00 and Y = 406,430.00; thence East 18,454.00 feet to a point having Coordinates of X = 1,751,040.00 and Y = 406,430.00; thence South 5,850.00 feet to a point on the North line of State Lease No. 20559, having Coordinates of X = 1,751,040.00 and Y = 400,580.00; thence West 1,685.00 feet along the North line of said State Lease No. 20559 to its corner having Coordinates of X = 1,749,355.00 Northwest 400,580.00; thence South 650.00 feet along the West line of said State Lease No. 20559 to a point having Coordinates of X = 1,749,355.00 and Y =399,930.00; thence West 16,769.00 feet to a point having Coordinates of X = 1,732,586.00 and Y = 399,930.00; thence North 6,500.00 feet to the point of beginning, containing approximately 261 acres, all as more particularly outlined on a plat on file in the Office of Mineral Resources, Department of Natural Resources. All bearings, distances and coordinates are based on Louisiana Coordinate System of 1927, (North or South Zone), applicable.

NOTE: The above description of the Tract nominated for lease has been provided and corrected, where required, exclusively by the nomination party. Any mineral lease selected from this Tract and awarded by the Louisiana State Mineral and Energy Board shall be without warranty of any kind, either express, implied, or statutory, including, but not limited to, the implied warranties of merchantability and fitness for a particular purpose. Should the mineral lease awarded by the Louisiana State Mineral and Energy Board be subsequently modified, cancelled or abrogated due to the existence of conflicting leases, operating agreements, private claims or other future obligations or conditions which may affect all or any portion of the leased Tract, it shall not relieve the Lessee of obligation to pay any bonus due thereon to the Louisiana State Mineral and Energy Board, nor shall the Louisiana State Mineral and Energy Board be obligated to refund any consideration paid by the Lessor prior to such modification, cancellation, or abrogation, including, but not limited to, bonuses, rentals and royalties.

Department of Natural Resources, its Offices or Commissions, as herein above reserved.

NOTE: This tract is located in an area designated by the Louisiana Legislature or the Wildlife and Fisheries Commission as a Public Oyster Seed Ground, Reservation, or area of Calcasieu or Sabine Lake. Proposed projects occurring in these areas will be evaluated on a case by case basis by Louisiana Department of Wildlife & Fisheries. Modifications to proposed project features including, but not limited to, access routes, well sites, flowlines, and appurtenant structures maybe required by the Louisiana Department of Wildlife and Fisheries. In addition, compensatory mitigation will be required to offset unavoidable habitat impacts.

Bidder	Cash	Price/	Rental	Oil	Gas	Other
	Payment	Acre				

